# Enhance the

#### picturesque park:

Expose gigantic rocks and meadows
Provide more



# opportunities for healthy activity:

Improve the recreation center, athletic fields, playgrounds & restrooms Improve forest and ecology health:

Remove invasive trees and the vines that are killing trees. Enhance habitat for birds and locally rare species such as Dusky Salamanders

## **Create opportunities for adventure:**


Provide rock climbing, mountain biking, skateboarding, and BMX biking

# Improve bike path continuity and connections to the community:

Construct a visible and continuous middle level path through the entire length of the park connecting to the High bridge

The rocks are cloaked in bittersweet and invasive trees, hiding their great beauty, they are sometimes gigantic, always scenic, and beckon exploration

#### Potential



The exposed bluff near Laurel Hill Terrace is 150 feet above the Harlem river

STAIRS WITH

RETAINING WALL

WALKWAY

LAUREL HILL

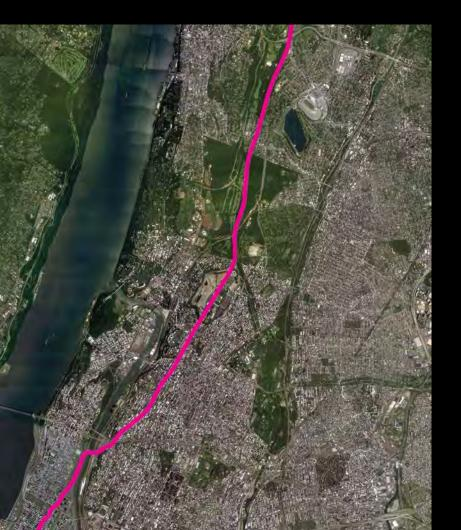
TERRACE

15' WALKWAY HARLEM RIVER DRIVE LAWN AND WALKWAY HARLEM RIVER DRIVE 8.4'

HARLEM RIVER

0'

The restoration of the High Bridge will make it possible to bike on the **Croton Aqueduct Trail** from Manhattan to Westchester



#### Potential



Restore and reveal the picturesque beauty of the park, provide a safe and scenic route through the middle

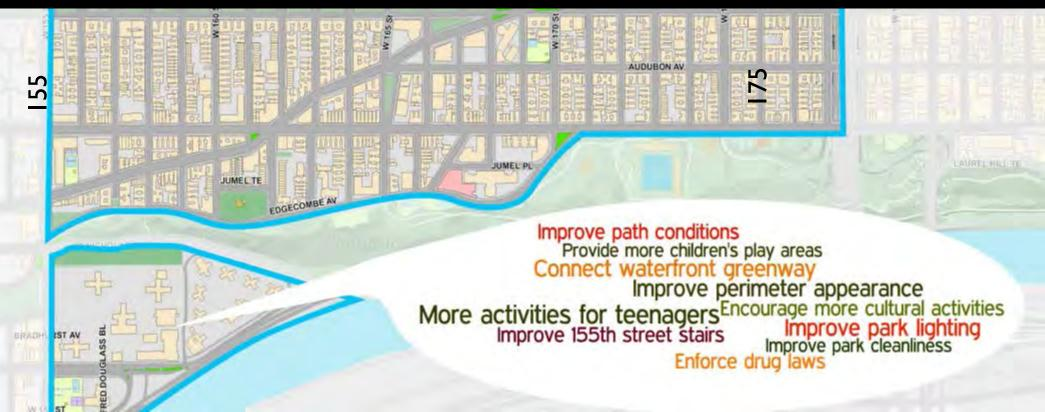
> Provide a safe and scenic route through the middle level of the park connecting to the High Bridge

Activate isolated areas with uses that are attractive to adventure seeking people, who will make maximum use of the rock outcroppings, steep topography and difficult sites

### Highbridge Park South

Community Concerns as reported on All Our Ideas

Each "word cloud" shows the top ten concerns people mentioned. If the type is larger, it means more people requested that item.



## Highbridge Park South

#### Community Concerns as reported on All Our Ideas

Each "word cloud" shows the top ten concerns people mentioned. If the type is larger, it means the item has a high probability of being requested by other community members.

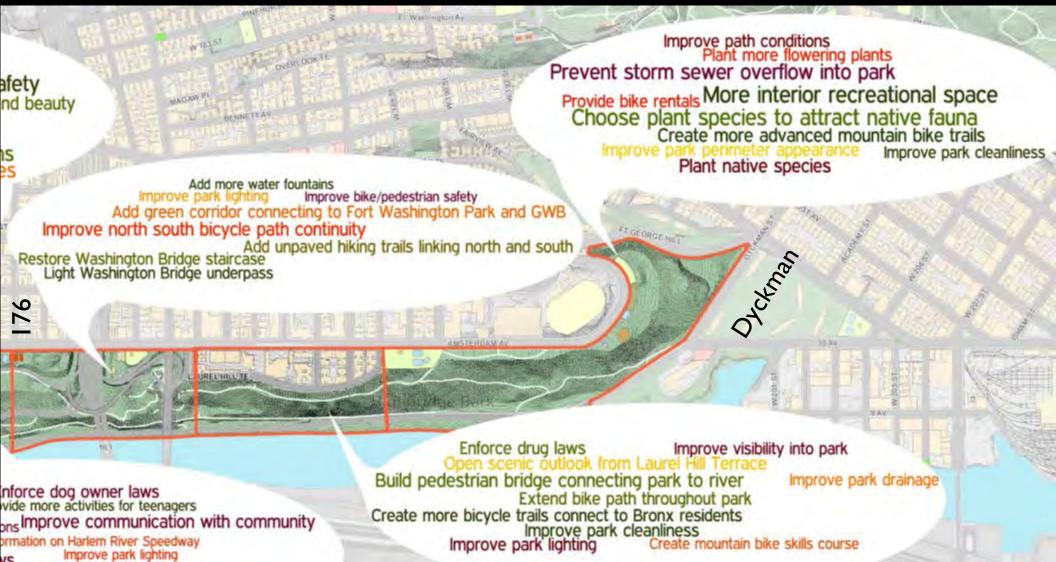


## Highbridge Park North

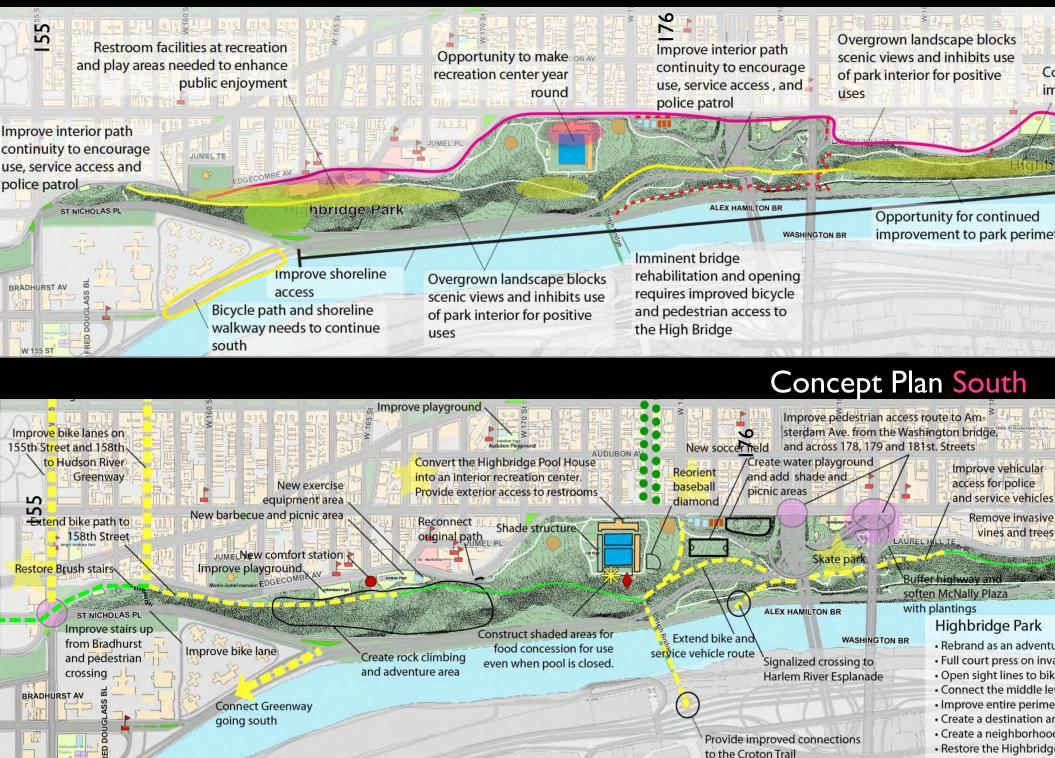
cleanliness

#### Community Concerns as reported on All Our Ideas

Each "word cloud" shows the top ten concerns people mentioned. If the type is larger, it means the item has a high probability of being requested by other community members.



#### Physical Issues South

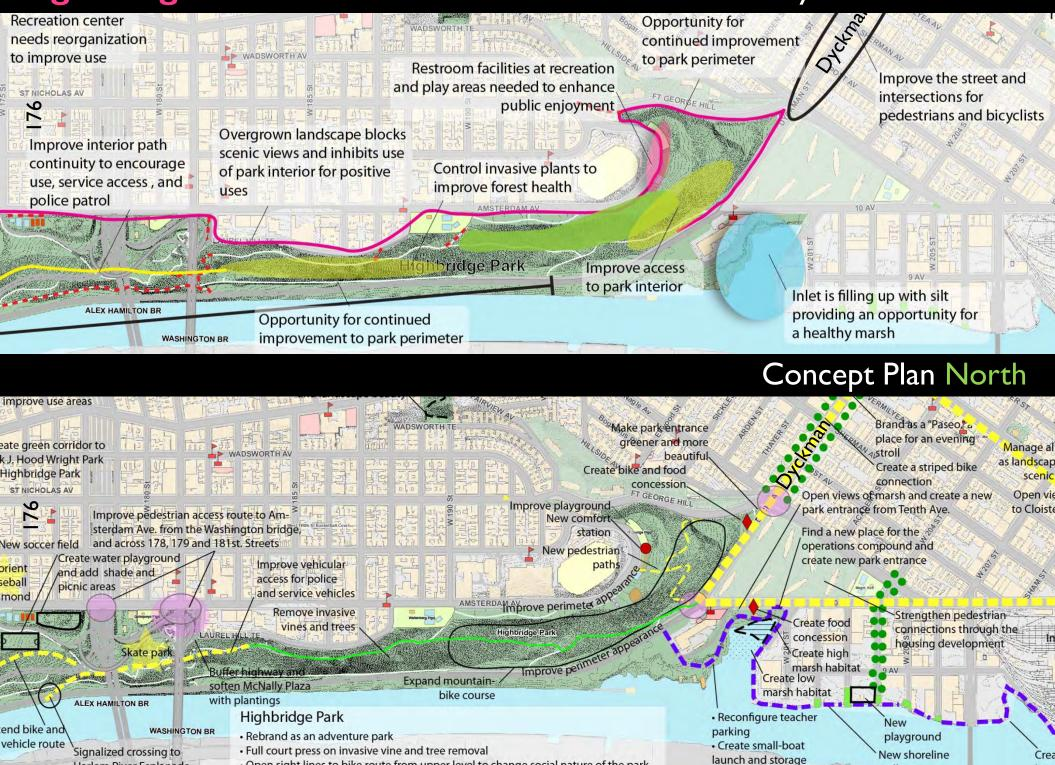


Harlem River Esplanade

#### Physical Issues North

walkway as

laun



Open sight lines to bike route from upper level to change social nature of the park

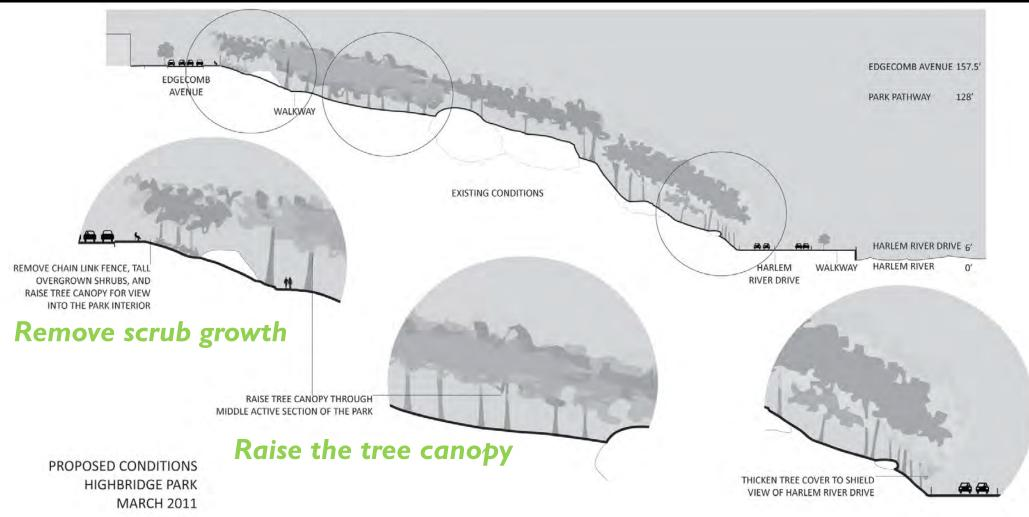
Provide restrooms Add play value and exercise opportunities to playgrounds

#### Develop rock climbing and adventure trails



Extend and connect middle level bike path from 158th St. to Dyckman St, with police access

### Open views of middle level path and scenic elements



#### Plant to block views of the highway.

Create an adventure trail through the park's middle level Provide opportunities to learn to climb rocks and explore rugged terrain

Increase path visibility from the upper level of the park, but keep it rustic


Remove scrub growth and invasive trees around rock outcroppings

Attract day camps

Encourage family adventure



# Highbridge Park Create opportunities for adventure



Remove pipe rail and benches in front of these major rocks

Provide training and programs to encourage the use of these rocks for adventure sports

Obtain sponsors or partners for training and programs

NEGHBORHOD, MANDERNESS Make the **Highbridge Recreation Center** 

a year-round family activity and fitness attraction

**Terrace Café** Access to top of the tower Local food café and catering, bike rentals Expand the Recreation Center

0

Rock and water spray play

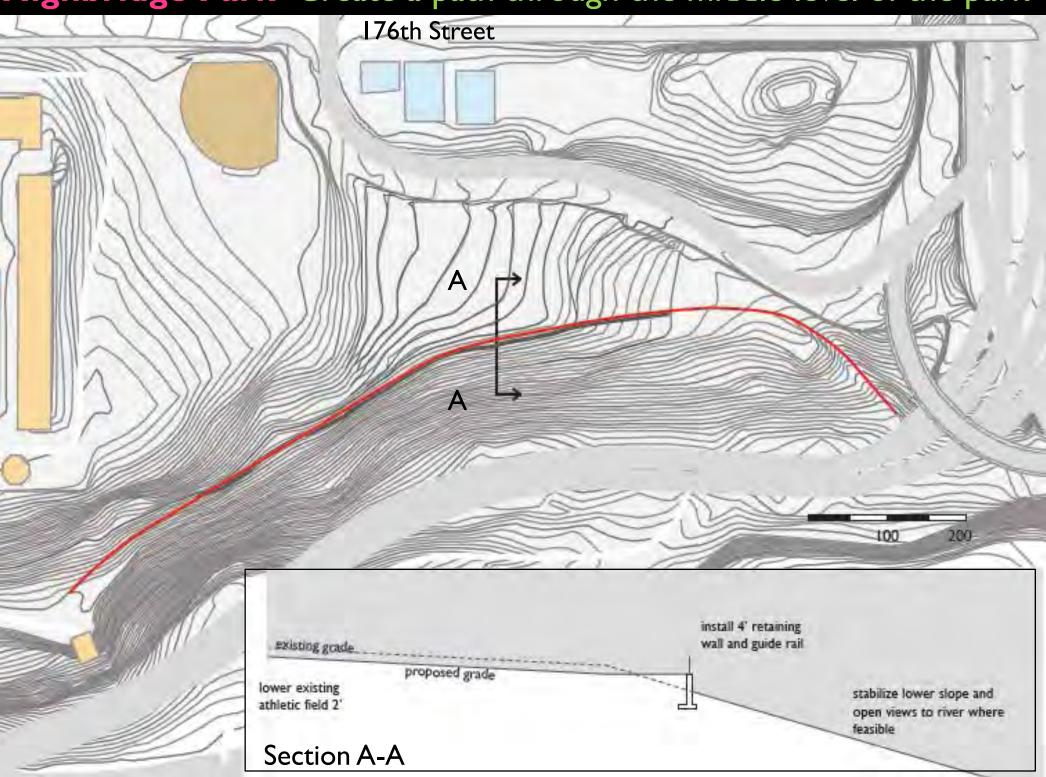
Connect the bike path from the High Bridge to 182<sup>nd</sup> Street

**Signalized** pedestrian crossing to the River

he restored **High Bridge** 

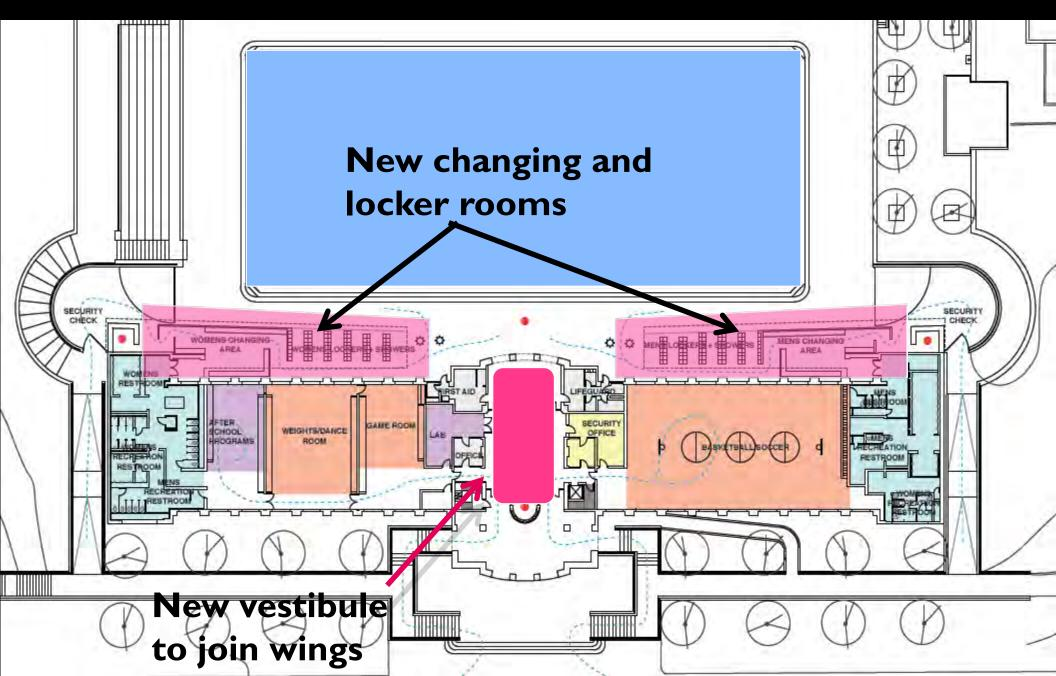
Skate park

#### Highbridge Park Create a path through the middle level of the park



#### **Highbridge Recreation Center**

Construct external locker rooms and a new vestibule to free up internal recreation space in the recreation center during the summer



#### **Highbridge Recreation Center**

Parsons School of Design students constructed the changing pavilions in Summer 2011.







Improve landscape beauty, recreational opportunities and traffic safety

Provide a

Install beautiful perimeter plantings

Stop drag racing on the street

Improve park character and pedestrian crossings along Dyckman St. Improve mountain biking trails and pedestrian paths-

Dyckman Street

Upgrade playgrounds

comfort station

connection to street Small boat launch and

**Remove invasive** vines and open views

**Construct** a walkway around Sherman creek and restore the marsh

norove part

storage

Activate isolated areas of the park with uses that are attractive to adventureseeking people, who will make maximum use of the rock outcroppings, steep topography and difficult sites

mountain biking





#### skateboarding





Restore forest health, ecological benefits, and scenic beauty

Remove invasive vines and trees, evaluate each species, its value or threat to the ecology, and develop a manual for treatment

Replant to establish forest balance and maintain scenic views

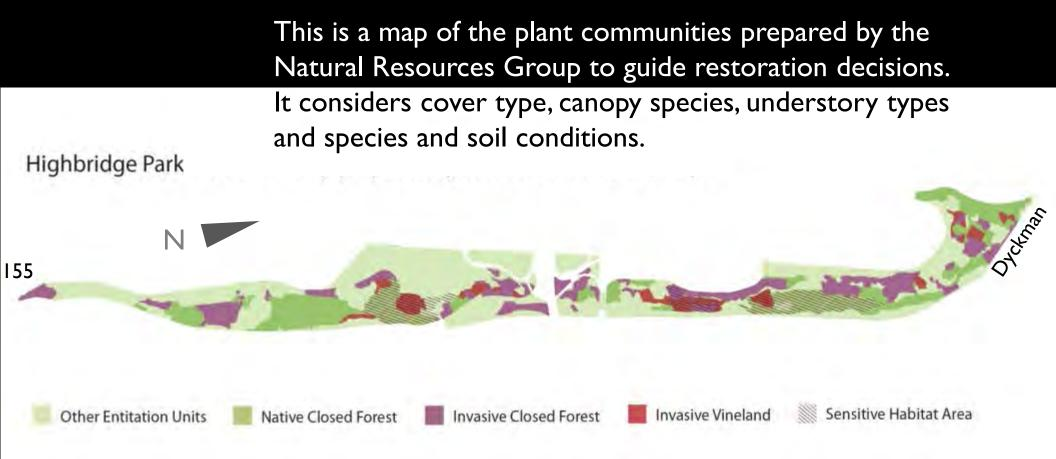
> Clear around rock areas and scenic viewpoints

Establish volunteer, and afterschool ecological restoration, educational and work programs



#### Remove invasive trees and vines

- Inspect important trees vulnerable to disease, such as the American Elm
- Protect sensitive areas, some are home to the Dusky Salamander, a NYC rarity, as well as garter snakes and white foot mice
- Update the entitation maps



#### The red and purple areas require attention or the vines will continue to kill trees

# Highbridge Park Open views of middle level path and scenic elements

Remove invasive trees and vines

Overlay maps of invasive trees and vines with maps of desirable and undesirable views, to plan removal and replanting

> Replant view corridors with middle scale trees, and meadows



Open views of middle level path and scenic elements

Remove tall fences and scrub growth that impedes views where dumping has subsided

Orient benches to face views

Locate benches at view points




Restore stair ensembles throughout park

Restore the stone stairs, parapets and fences

Remove improper pointing and painting from the structure

Light structures for scenic interest and pedestrian safety

Remove domestic scale planters



# Redevelop the Dyckman Rest area for bike rentals and food concession

Provide attractive food vendors and an eating place

Develop a waiting area for livery car operators

> Develop a mountain bike rental and concession



Improve perimeter appearance

Extend the perimeter treatment of Jackie Robinson Park

Replace the guardrail with a wooden barrier rail

> Replace vandal resistant benches with a decorative metal bench

Redesign vehicular gates



Develop a rustic landscape plan that highlights the rocks and captures the water from springs and street

- Create interesting views into the landscape
- Establish new paths up to Amsterdam Avenue from Dyckman street
- Regrade to create low areas to capture water and support plantings
- Correct faulty storm sewers on Amsterdam Avenue



